

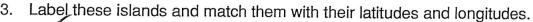
North America

Use the maps or additional references to complete the following.


1. Label the Arctic Ocean, Atlantic Ocean, and Pacific Ocean.

2.	Label these bodies	of water	and match	them with	their lat	itudes and	longitudes.
----	--------------------	----------	-----------	-----------	-----------	------------	-------------

1			ton thon	With the
_ (-	_ Hudson Bay	a.	70°N	60°W
<u>G</u>	Gulf of Mexico	b.	15°N	75°W
B	Caribbean Sea	C.	60°N	90°W
F	Gulf of St. Lawrence	d.	09°N	80°W
A	Baffin Bay	e.	58°N	145°W
#	Beaufort Sea	f.	48°N	62°W
E	Gulf of Alaska	g.	25°N	90°W
\mathcal{D}	Panama Canal	h.	72°N	140°W



70°N	110°W
18°N	67°W
18°N	78°W
18°N	73°W
22°N	80°W
70°N	40°W
70°N	72°W
49°N	56°W
	18°N 18°N 18°N 22°N 70°N 70°N



4. Label these countries: Mexico, United States, Canada, Panama, Cuba, Nicaragua, Costa Rica, Dominican Republic, and Bahamas.

Using map 2a, answer the following statements as true or false. If you cannot answer from the map, put a question mark to indicate that not enough information is given.

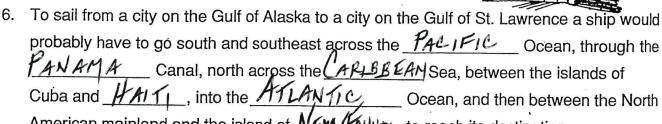
rom the map, put a question mark to indicate that not enough info Baffin Bay is west of Greenland.

The Caribbean Sea lies southwest of the Gulf of Mexico.

Haiti is on the same island as the Dominican Republic.

Lake Superior is larger than Great Bear Lake.

The Gulf of St. Lawrence is just west of Newfoundland.



American mainland and the island of New to reach its destination.